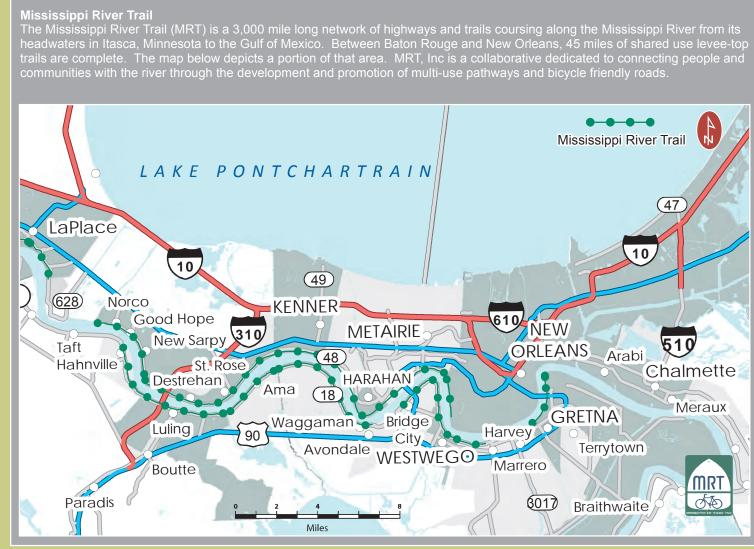


Mississippi Bridges and Other Major Structures Please note: Although bicyclists are permitted on most non-interstate bridges in Louisiana, these structures were not designed with bicyclists in mind, and may contain all or some of the following characteristics: Steep grades of 5% or greater, railings less than 54" in height, open metal grate decks, low sign faces protruding past barrier, drainage grates, temperature sensitive expansion joint gaps or finger joints, sliding plates that may not have slip resistant surfaces. Bicyclists should exercise due caution commensurate with their expertise when attempting to traverse any high level structures.



River Crossings

1-20 Vicksburg Bridge

US 84 Natchez-Vidalia Bridge

US 190 Huey P. Long Bridge

Baton Rouge, LA.

Destrehan, LA.

New Orleans, LA.

No bikes allowed.

LA 1 Atchafalaya Bridge

1-55 / US 51

I-55 Frontage Road

LA 10 John James Audubon Bridge

LA 3213 Veterans Memorial Bridge

I-310 Hale Boggs Memorial Bridge

US 90-BUS Greater New Orleans Bridge

US 190 Atchafalava Basin Bridge

LaPlace, LA to Ponchatoula, LA.

Metairie, LA to Mandeville, LA.

I-10 Twin Span Bridge

ADT 2,500.

New Orleans, LA to Slidell, LA.

US 90 Chef Menteur Pass Bridge

US 90 Bridge over the Rigolets

Laplace, LA to Ponchatoula, LA (24 miles).

US 90 Huey P. Long Bridge

Natchez, LA. Four lanes, no shoulders, 35 MPH, ADT 23,300.

Gramercy, LA. Four lanes, no shoulders, 55 MPH, ADT 12,000.

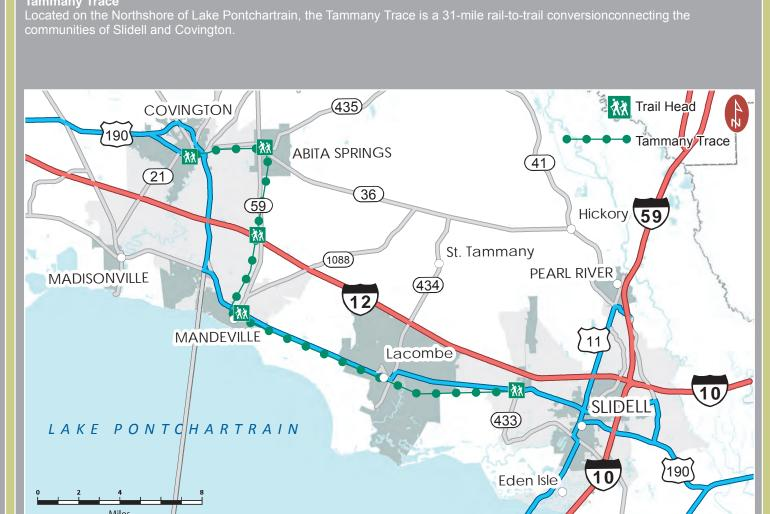
Metairie, LA. Four lanes, no shoulders, 45 MPH, ADT 47,500.

Lake Pontchartrain / Lake Maurepas Crossings

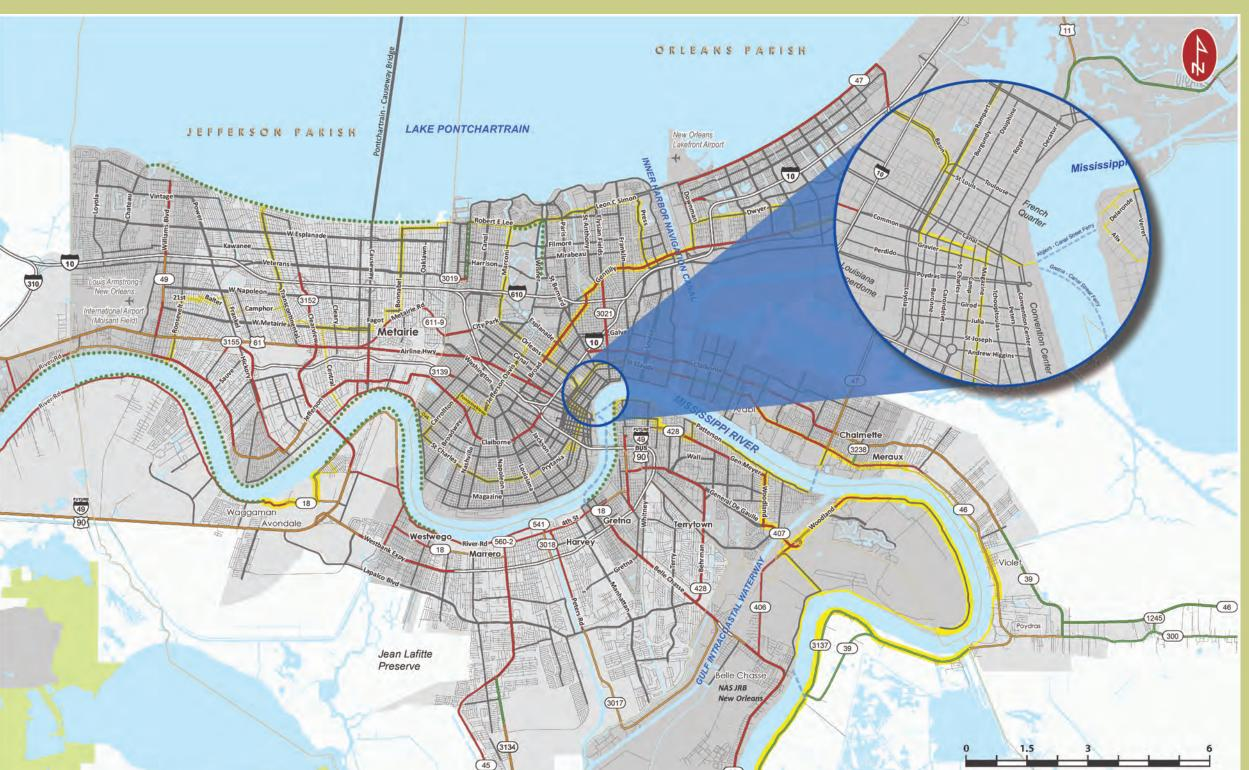
Two lanes, Posted Speed unknown, ADT unknown.

New Orleans, LA to Slidell, LA. Two lanes, 55MPH, ADT 8,800.

Delta, LA.



Miles



"I thought of that while riding my bicycle. Albert Einstein

on the Theory of Relativity

SAFETYIS A SHARED

RESPONSIBILITY



IT'S SAFER. IT'S COURTEOUS. IT'S THE LAW.

Safety Tips and Bike Laws

Obey traffic signs and signals: Bicycles must be driven like other vehicles, by law Bicyclists have all the rights and responsibilities as drivers of other vehicles. Pedestrians in crosswalks have the right of way. (RS 32:194)



hoose the best way to turn left: here are two ways to make a left turn. (1) Like a motorist: ignal move into left lane and turn left. (2) You can ride traight to the far side corner and use the far corner rosswalk as a pedestrian.

Louisiana Bicycle Resources

(225) 379-1954

P.O. Box 94245

1-800-99-GUMBO

Bike Louisiana

Brian.Parsons@la.gov

Baton Rouge, LA 70802

www.louisianatravel.com

www.bikelouisiana.com

Average Daily Traffic

www.dotd.la.gov/highways/tatv/

www.destinationzerodeaths.com

Transportation and Development

Destination Zero Deaths

Production Information

conditions on those routes.

ouisiana Revised Statutes.

Louisiana Department of Transportation and

Development Bicycle and Pedestrian Program

www.dotd.louisiana.gov/planning/highway_safety/bike_ped/

Louisiana Department of Culture, Recreation and Tourism

This map was produced by Burk-Kleinpeter, Inc., in association

with SW Leader, Inc. for the Louisiana Department of

The bicycle condition information included on this map is not a guarantee of safe bicycling conditions. Most of the state-maintained system in Louisiana was not specifically

designed with bicycle users in mind. This route planning

tool is meant to be a guide for users to indicate the anticipated bicycle level of service, based on a computer

algorithm and available databases. The exact routes

identified may not necessarily be the best real world

individual preferences. The user of this map is responsible

for evaluating conditions, traffic and routes that are suitable

for his or her individual riding skill level. The organizations

Twenty thousand copies of this map were printed at a cost of \$.22 each by K-B

Offset Printing, Inc., 3500 East College Ave., Ste. 1000, State College, PA

material was published in accordance with the provisions of Title 43 of the

16801, as a service to the tourists of Louisiana and its public. Printing of this

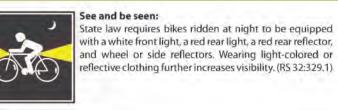
that contributed to this map do not assume liability for

routes due to limitations in the available data and



Watch out for parallel-slat sewer grates, gravel, oily avement or debris. Cross railroad tracks at right angles.

For better control as you move across bumps and other nazards, stand up on your pedals.

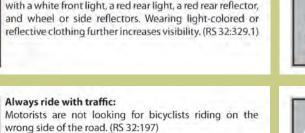


land signals tell motorists and pedestrians what you

ntend to do; your movements affect them. Signal as a

matter of law, courtesy, and self-protection. (RS 32:106)

Use appropriate lanes for turning right, left, or going hrough an intersection. Don't use a turn lane when going



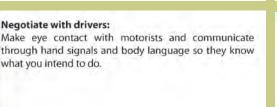
straight. Don't turn left from the right lane.



assing on the right can be hazardous: Motorists may not look for or see a bicyclist passing on



Get in the middle of the lane at busy intersections and whenever you are moving at the same speed as traffic. When riding slower than other traffic, ride as far to the right as practicable and safe. Use bike lanes when present, but exit them to make left turns, pass obstructions and to woid hazards. (RS 32:197 A)



Learn to look over your shoulder without losing your

balance or swerving left. Some riders use a rear-view

front, or far behind, not beside! o insure drivers of large vehicles (trucks, buses, and motor homes) can see you, stay out of their blind spots. Never pass on the right side. Ride far enough behind for the driver to see you, and at least 4 feet from the sides so you can't fall under a large vehicle.

Other Important Louisiana Bicycle Laws: Bicycles are not allowed on Interstate highways. (RS 32:263) Cars must maintain at least three feet from a bicycle when passing. (RS 32:76.1)

Scan the road behind:

Bicycles are considered legal vehicles and have all the rights and responsibilities as drivers of other vehicles. (RS 32:1(92)) Ride no more than two side-by-side on the street. (RS 32:197)

Legend

State Highway Network

Critical Link City / Parish Network

Local Streets

What is a Suggested Route?

side of the state highway map.

What is a Critical Link?

High Ease of Use (four or more lane highway) High Ease of Use (two-lane highway)

Moderate Ease of Use (two-lane highway)

Interstate or Other Non-bicycle Route

Key Terms and Frequently Asked Questions

While the Bicycle Suitability Model provides a score for each segment of the state highway system, there are routes that are preferred by local cyclists, or designated in some official capacity as a preferred inter-city

cycling route. These include the Southern Tier designated by the Adventure Cycling Association and the Mississippi River Trail, designation by Mississippi River Trail, Inc. Suggested routes are found on the front

While the Bicycle Suitability Model provides a score for each segment of the state highway system, there

was not available to develop a score for each of these segments of road, it is recognized that these other

non-state highways are often times a preferred route for cyclists within urban areas. These routes were developed with assistance from local cyclists, where available. Critical links can be found on the major

are many other parish, city and local streets that provide access to cyclists in urban areas. Though the data

Arterial or Collector Street

Low Ease of Use (four or more lane highway)

Low Ease of Use (four or more lane highway)

Moderate Ease of Use (four or more lane highway)

53

BATON

ROUGE FARISH

986

(987-3)

Children under 12 must wear a helmet. (RS 32:199) Children who weigh less than forty pounds or are less than forty inches must be properly seated in and secured to a restraining seat. (RS 32:199) One person per seat. (RS 32:195)

One hand on the handlebars at all times. (RS 32:195) Every bike must have at least one working brake. (RS 32:346)

Gurney Rd

Route Markers

Interstate

US Highway

Other Designation - Ferry

Louisiana Highway

Shared-Use Trail

All Weather Access Road

Louisiana Bicycle Suitability Map BATON MOUC S'Harrell's Ferry Rd

Bicycle Advocacy Groups

Baton Rouge Advocates for Safe Streets (BRASS) Baton Rouge, LA 70893

Bike Easy New Orleans

P.O. Box 19371 New Orleans, LA 70179

Monroe, LA 71201

Monroe Advocates for Safe Streets (MASS)

www.batonrougebikeclub.org

www.crescentcitycyclists.org

Racing and Touring Clubs

Baton Rouge Bicycle Club

Baton Rouge, LA

Bayou Country Cyclists Houma & Thibodaux, LA

Cajun Cyclists

Lafayette, LA

www.cajuncyclists.bicycleracing.com

LA-MS Bicycle Racing Information

Crescent City Cyclists New Orleans, LA

Jolly Roger Cycling Lake Charles, LA

New Orleans Bicycle Club www.neworleansbicycleclub.org

Twin City Cyclists

www.jollyrogercyclingclub.cor

New Orleans, LA