## + 33°00'N -91°45'W

# + 32°55'N -91°45'W

+ 32°50'N -91°45'W

+ 32°45'N -91°45'W

## + 32°40'N -91°45'W

001ms001\85Common\85SharedMaps\Parish Maps\WestCarroll\West\_Carroll.mxd

THIS MAP HAS BEEN PREPARED BY THE LOUISIANA DEPARTMENT OF TRANSPORTATION AND DEVELOPMENT OFFICE OF MULTIMODAL PLANNING CARTOGRAPHY/GIS UNIT IN COOPERATION WITH THE U.S. DEPARTMENT OF TRANSPORTATION-FEDERAL HIGHWAY ADMINISTRATION. DATA ON THIS MAP IS INTENDED FOR INTERNAL PLANNING USE ONLY. ALTHOUGH THIS DATA HAS BEEN SUBJECTED TO MANY RIGOROUS TESTS – ALL WITH EXCELLENT RESULTS – NO WARRANTY, EXPRESSED OR IMPLIED, IS MADE AS TO THE ACCURACY OF THE DATA, NOR SHALL THE FACT OF DISTRIBUTION CONSTITUTE ANY SUCH WARRANTY. DOTD ASSUMES NO LIABILITY IN ANY CONNECTION THERE-WITH, AND ASSUMES NO PERPONSIPILITY TO DISTRIBUTE FUTURE www.dotd.louisiana.gov – GIS/Maps Online

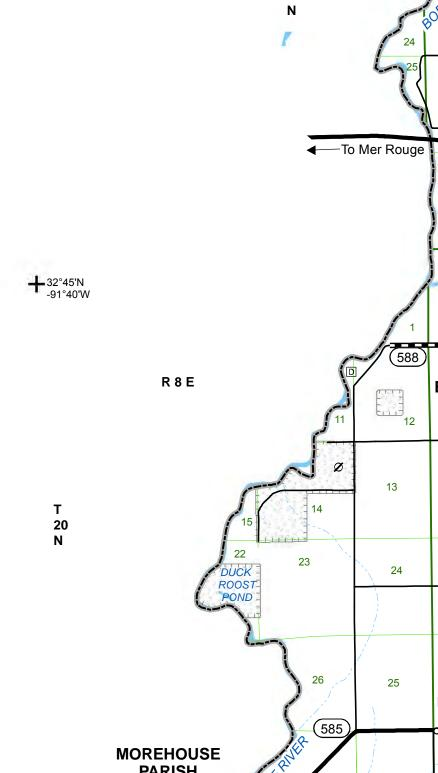
### +33°00'N -91°40'W

#### +32°55'N -91°40'W

### + 32°50'N -91°40'W

MOREHOUSE PARISH

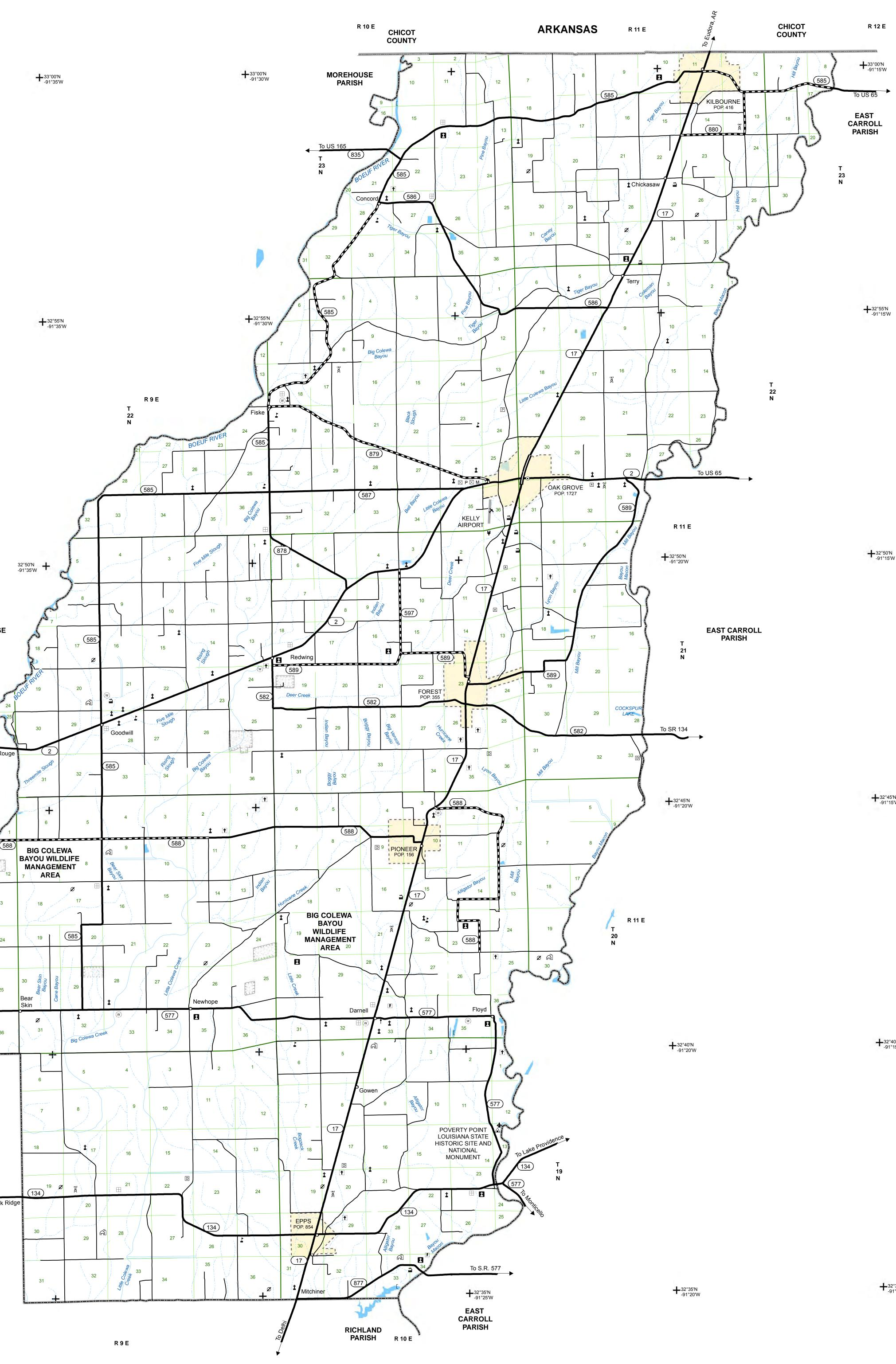
21



MOREHOUSE PARISH + 32°40'N -91°40'W R 8 E

RICHLAND PARISH 19 To Oak Ridge

AND ASSUMES NO RESPONSIBILITY TO DISTRIBUTE FUTURE MODIFICATIONS OR CORRECTIONS THAT MAY BE MADE. PRINTED COPIES OF THIS MAP ARE AVAILABLE FOR PUBLIC USE AT A NOMINAL COST. PLEASE SEE THE FOLLOWING CONTACT INFORMATION: PROJECTION: NAD\_1983\_UTM\_Zone\_15N Transverse\_Mercator False\_Easting: 500000.000000 False\_Northing: 0.000000 Central\_Meridian: -93.000000 Scale\_Factor: 0.999600 Latitude\_Of\_Origin: 0.000000 HORIZONTAL DATUM: NORTH AMERICAN DATUM OF 1983 DEPARTMENT OF TRANSPORTATION AND DEVELOPMENT GENERAL FILES – MAP SALES P.O. BOX 94245 BATON ROUGE, LA 70804-9245 (225) 379-1107



+ 33°00'N -91°10'W -91°10'₩

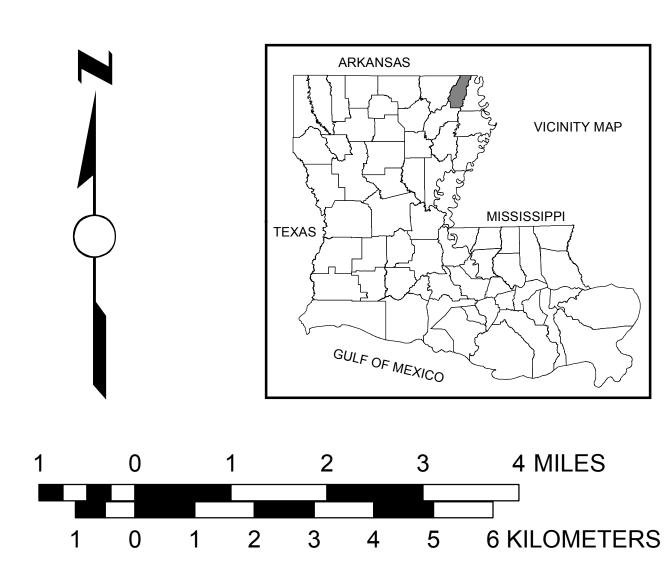
+32°50'N -91°10'W + 32°50'N -91°15'W

+ 32°45'N -91°15'W

+32°40'N -91°10'W +32°40'N -91°15'W

+32°35'N -91°10'W +32°35'N -91°15'W

10		Frankri	
55]			
2	U.S. HIGHWAY SYSTEM	血	COURTHOUSE
	STATE HIGHWAY SYSTEM	⊠ C	DOTD FACILITY - CONSTRUCTION UNIT
	DIVIDED HIGHWAY WITH CONTROL OF ACCESS	D	DOTD FACILITY - DISTRICT HEADQUARTERS
	DIVIDED HIGHWAY WITH FRONTAGE ROADS	ΜH	DOTD FACILITY - MAIN HEADQUARTERS
<b>5555555555555</b>	MULTI-LANE UNDIVIDED HIGHWAY	M	DOTD FACILITY - MAINTENANCE UNIT
	MULTI-LANE DIVIDED HIGHWAY	P	DOTD FACILITY - PROJECT ENGINEER OFFICE
	PAVED ROAD	⊠SS	DOTD FACILITY - STORAGE SITE
	BITUMINOUS ROAD	⊠S	DOTD FACILITY - SUB-DISTRICT HEADQUARTERS
	GRAVEL ROAD	$\bigcirc$	FAIRGROUND OR RACETRACK
	PUBLIC ROAD	272 202	FERRY BOAT TERMINAL BUILDING
= = =	PROPOSED HIGHWAY	Ħ	FIRE STATION
	HIGHWAY BRIDGE (MORE THAN 20' SPAN)		FISH HATCHERY
3	HIGHWAY BRIDGES CLOSELY SPACED	D	GARBAGE DUMP
		-	
,	HIGHWAY DRAWBRIDGE		GOLF COURSE
	HIGHWAY TUNNEL	ഫീ	GRAIN ELEVATOR
F F	OVERHEAD STRUCTURE	×	GRAVEL, SAND, CLAY OR DIRT PIT
T F	PUBLIC FERRY (FF - FREE, TF - TOLL)	¥.	GREAT RIVER ROAD DESIGNATION
	STATE BOUNDARY	-@-	HELIPORT
	PARISH BOUNDARY	+	HOSPITAL
	INCORPORATED AREA BOUNDARY	1	INDUSTRIAL FACILITY
	UNINCORPORATED AREA BOUNDARY	Ø	LANDING STRIP
	TOWNSHIP/RANGE LINE	+.30°05'N	LATITUDE/LONGITUDE
	SECTION LINE	$\mathbf{X}$	LIGHTHOUSE
	MATCH LINE	☆	LOCAL HISTORIC SITE
	RAILROAD	0	
	RAILROAD STATION (HISTORICAL)	M -	MILITARY FACILITY
	RIVER, LAKE, RESERVOIR, OR POND	é	MUNICIPAL BUILDING
	INTERMITTENT STREAM		MUSEUM - NON-STATE OWNED
	STREAM		MUSEUM - STATE OWNED
	CANAL	Ţ	NASA FACILITY
	HEAD OF NAVIGATION		NATIONAL PARK
NAV	NAVIGABLE WATERWAY	$\langle \!\!\! 0 \rangle$	NATIONAL HISTORIC PARK AND PRESERVE
<b></b>	OPERATED SHIP AND BARGE LINES	0	NURSING HOME
[	DAM ON WATERWAY	۲	OBSERVATION TOWER
	LOCK ON WATERWAY	÷	PARISH HEALTH UNIT
	LOCK AND DAM ON WATERWAY	P	PARK
	CONTROL STRUCTURE ON WATERWAY	*	POLICE STATION
00	DOCK, PIER, OR LANDING ON WATERWAY		PORT - DEEP DRAFT
	LEVEE OR DIKE		PORT - EMERGING
	LEVEE OR DIKE WITH ROAD		PORT - SHALLOW DRAFT
<pre>k * * *</pre>	NATIONAL FOREST	Ť	POST OFFICE
	WILDLIFE AREAS	Ŧ	POWER PLANT
	CITY LIMITS		PUBLIC BEACH
⊗	STATE CAPITOL		PUBLIC BOAT LAUNCH
۲	PARISH SEAT	*	PUBLIC FERRY DOCK
0	CITY, TOWN, VILLAGE, OR COMMUNITY	ł	PUBLIC LIBRARY
×	AIRPORT - LIMITED FACILITY		PUBLIC RECREATION AREA
×	AIRPORT - MAJOR FACILITY	<b>m</b>	RAILROAD FREIGHT FACILITY
Ø	AIRWAY LIGHT BEACON		RANGER STATION
ê	AMTRAK TERMINAL	Ċ	RESEARCH STATION
		_	
0		•	INTERSTATE REST AREA
AS	ANIMAL SHELTER	0	RODEO FACILITY
	ANTEBELLUM HOME		SCENIC SITE
¥	ARMORY OR NATIONAL GUARD UNIT		SCHOOL OR UNIVERSITY
Å	ASTRONOMICAL OBSERVATORY	S	SCRAP YARD
A	AUTO SALVAGE YARD	٢	SEAPLANE FACILITY
•	BALLFIELD	S	SEWAGE TREATMENT FACILITY
	BUS TERMINAL	\$	STATE HISTORIC SITE
▲	CAMP SPONSORED BY AN ORGANIZATION	₹	STATE PARK
	CEMETERY	4	STATE PRESERVATION AREA
t	CHURCH	ξ.	STATE WELCOME CENTER
ſ	CHURCH AND SCHOOL	?	TOURIST INFORMATION CENTER
8	CHURCH W/ CEMETERY ADJACENT	•• (₩)	WATER SUPPLY SYSTEM
L) XQ		_	
<u> </u>		WP •	
	COMMUNICATIONS TOWER	<b>A</b>	WEIGH STATION
Î	COMMUNITY HALL		



#### WEST CARROLL PARISH

#### LOUISIANA

MAP UPDATED FEBRUARY 2012 CENSUS 2010 POPULATION 11,604 PREPARED BY THE DEPARTMENT OF TRANSPORTATION AND DEVELOPMENT OFFICE OF MULTIMODAL PLANNING IN COOPERATION WITH THE U.S. DEPARTMENT OF TRANSPORTATION FEDERAL HIGHWAY ADMINISTRATION

WEST CARROLL PARISH 62

SHEET 1 OF 1